

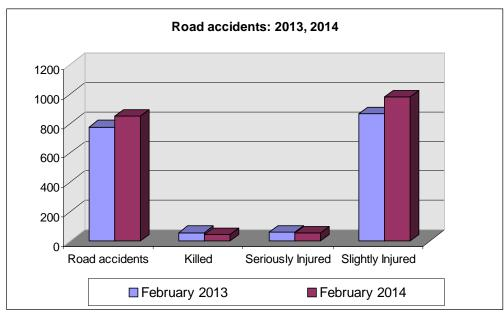
Piraeus, 30 April 2014

PRESS RELEASE

ROAD ACCIDENTS: February 2014

In February 2014 the road traffic accidents, which occurred in Greece resulting in injured or killed persons, increased by 9.4% in comparison with the corresponding month of 2013 (850 road accidents in February 2014 against 777 road accidents in February 2013).

Among the casualties of the injury-causing accidents that occurred in February 2014, 46 persons were killed, 54 persons were seriously injured and 980 persons were slightly injured. In contrast, in February 2013 the corresponding figures were: 58 persons killed, 61 seriously injured and 866 slightly injured. Therefore, road accident casualties in February 2014 recorded a decrease by 20.7% for persons killed, by 11.5% for persons seriously injured and an increase by 13.2% for persons slightly injured.



Contact: Social Statistics Division Justice and Public Order Statistics Section

K. Theodoraki

Tel : +30 213 1352771 Fax : +30 213 1352764

Table 1. Road accidents and casualties, by region (NUTS 2) and department - February 2013 and 2014

Region and Department	Road Accidents			Killed			Seriously Injured			Slightly Injured		
	2013	2014	%	2013	2014	%	2013	2014	%	2013	2014	%
Greece, total	777	850	9.4%	58	46	-20.7%	61	54	-11.5%	866	980	13.2%
Anatoliki Makedonia, Thraki (East Macedonia and Thrace)	23	31	34.8%	4	5	25.0%	4	1	-75.0%	23	34	47.8%
Drama	4	5	25.0%	C	1		0	0		4	4	
Evros	7	7	0.0%	C	1		0	0		8	6	
Kavala	6	9	50.0%	C	0		2	1		7	13	
Xanthi	4	7	75.0%	1	2		1	0		3	8	
Rodopi	2	3	50.0%	3	1		1	0		1	3	
Kentriki Makedonia (Central Macedonia)	139	177	27.3%	5	10	100.0%	8	6	-25.0%	170	211	24.1%
Imathia	9	7	-22.2%	2	1		0	0		13	8	
Thessaloniki	114	135	18.4%	2	1		4	3		133	164	
Kilkis	4	11	175.0%	C	1		0	1		6	19	
Pella	4	8	100.0%	1	2		3	2		5	6	
Pieria	4	10	150.0%	C	0		0	0		6	12	
Serres	3	3	0.0%	C	3		0	0		4	1	
Chalkidiki	1	3	200.0%	C	2		1	0		3	1	
Dytiki Makedonia (West Macedonia)	10	2	-80.0%	1	0	-100.0%	1	0	-100.0%	10	4	-60.0%
Grevena	2	0	-100.0%	C	0		0	0		2	0	
Kastoria	2	1	-50.0%	C	0		0	0		3	2	
Kozani	6	1	-83.3%	1	0		1	0		5	2	
Florina	0	0	0.0%	C	0		0	0		0	0	
Ipeiros (Epirus)	8	8	0.0%	2	1	-50.0%	4	0	-100.0%	7	14	100.0%
Arta	3	1	-66.7%	1	0		2	0		0	1	
Thesprotia	3	4	33.3%	1	0		1	0		3	11	
Ioannina	1	2	100.0%	C	1		0	0		4	0	
Preveza	1	1	0.0%	C	0		1	0		0	2	
Thessalia (Thessaly)	22	25	13.6%	9	7	-22.2%	3	3	0.0%	12	18	50.0%
Karditsa	8	8	0.0%	1	1		0	1		8	7	
Larisa	9	9	0.0%	5	2		2	1		3	6	
Magnisia	4	3	-25.0%	3	1		1	1		0	1	
Trikala	1	5	400.0%	C	3		0	0		1	4	
Ionioi Nisoi (Ionian Islands)	10	7	-30.0%	2	2	0.0%	1	0	-100.0%	9	5	-44.4%
Zakynthos	5	1	-80.0%	C	0		0	0		7	1	
Kerkyra	4	5	25.0%	2	2		0	0		2	3	
Kefallinia	0	1	-	C	0		0	0		0	1	
Lefkada	1	0	-100.0%	C	0		1	0		0	0	

Table 1. Continued

Region and Department	Road Accidents			Killed			Seriously Injured			Slightly Injured		
	2013	2014	%	2013	2014	%	2013	2014	%	2013	2014	%
Dytiki Ellas (West Greece)	32	34	6.3%	2	3	50.0%	5	5	0.0%	40	35	-12.5%
Aitolia, Akarnania	13	15	15.4%	0	2		1	0		18	16	
Achaia	14	12	-14.3%	0	0		1	2		21	16	
lleia	5	7	40.0%	2	1		3	3		1	3	
Sterea Ellas	27	24	-11.1%	4	2	-50.0%	10	2	-80.0%	27	28	3.7%
Voiotia	7	6	-14.3%	1	0		3	0		6	6	
Evvoia	9	12	33.3%	2	2		4	2		6	13	
Evrytania	0	0	0.0%	0	0		0	0		0	0	
Fthiotida	11	6	-45.5%	1	0		3	0		15	9	
Fokida	0	0	0.0%	0	0		0	0		0	0	
Attiki (Attica)	447	494	10.5%	20	10	-50.0%	17	25	47.1%	489	580	18.6%
Peloponnisos (Peloponnese)	29	26	-10.3%	5	1	-80.0%	2	7	250.0%	48	30	-37.5%
Argolida	6	7	16.7%	2	0		0	1		4	9	
Arkadia	2	1	-50.0%	0	0		0	0		7	1	
Korinthia	9	11	22.2%	1	0		1	4		22	11	
Lakonia	6	3	-50.0%	0	0		1	2		7	2	
Messinia	6	4	-33.3%	2	1		0	0		8	7	
Voreio Aigaio (North Aegean)	2	8	300.0%	0	0	0.0%	1	2	100.0%	1	8	700.0%
Lesvos	2	7	250.0%	0	0		1	2		1	7	
Samos	0	0	0.0%	0	0		0	0		0	0	
Chios	0	1	-	0	0		0	0		0	1	
Notio Aigaio (South Aegean)	12	3	-75.0%	2	0	-100.0%	2	0	-100.0%	12	4	-66.7%
Dodekanisos	6	2	-66.7%	1	0		1	0		6	3	
Kyklades	6	1	-83.3%	1	0		1	0		6	1	
Kriti (Crete)	16	11	-31.3%	2	5	150.0%	3	3	0.0%	18	9	-50.0%
Irakleio	8	4	-50.0%	1	2		3	2		7	2	
Lasithi	5	0	-100.0%	1	0		0	0		5	0	
Rethymni	1	1	0.0%	0	2		0	0		3	0	
Chania	2	6	200.0%	0	1		0	1		3	7	

Table 2. Road accidents and casualties, for the period January - February of the years 2012, 2013 and 2014

Period:	Janı	ıary - Febrı	Percentage Change				
	2012	2013	2014	2013/2012	2014/2013		
Road accidents	1,548	1,634	1,703	5.6	4.2		
Killed	140	122	104	-12.9	-14.8		
Seriously injured	166	138	117	-16.9	-15.2		
Slightly injured	1,712	1,825	1,959	6.6	7.3		
Casualties-Total	1,878	1,963	2,076	4.5	5.8		

Diagram 1: Road accidents per 100,000 inhabitants

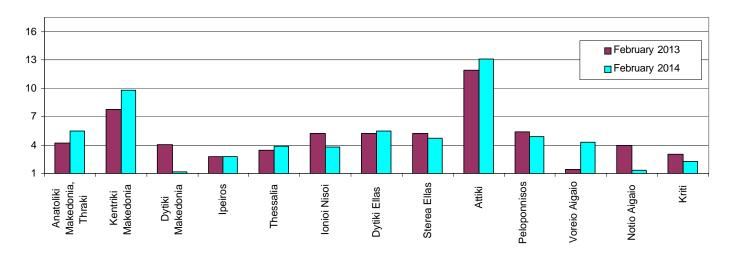


Diagram 2: Persons killed per 100,000 inhabitants

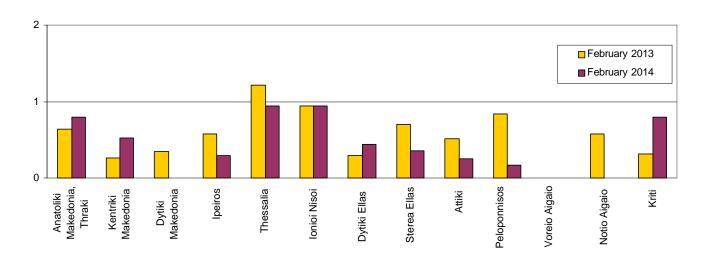


Diagram 3: Persons seriously injured per 100,000 inhabitants

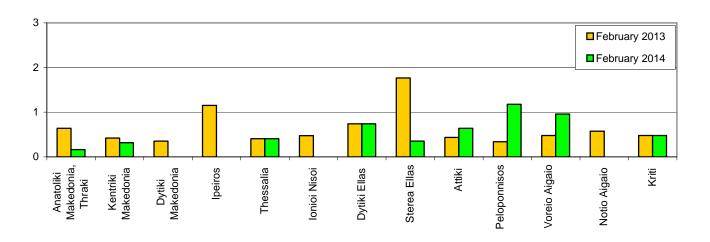
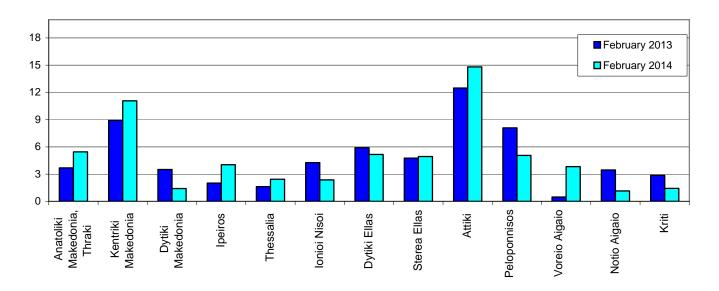


Diagram 4: Persons slightly injured per 100,000 inhabitants



EXPLANATORY NOTES

Survey on Road Accidents

The survey on road accidents is conducted on a monthly basis and it records, for each Department of Greece and for each month separately, the number of accidents by fatal and/or non-fatal accident, as well as the number of persons injured by categories (drivers, passengers, pedestrians). On a yearly basis, road accidents are further analyzed.

The competent agencies for filling in/collecting the questionnaires on road accidents are the local Police Authorities and the local Port Authorities of Greece.

The lower level of analysis for the place where an injury road accident occurred is the settlement (oikismos), which is described by a 8-digit geographic code. Data are collected on a monthly basis.

The main variables are the following: place of accident, kind of road, casualties, conditions of road surface and type of road.

Legal basis

The Survey on Road Traffic Accidents is governed by Council Decision 93/704/EC.

Reference Period

01.02.2014 to 28.02.2014

Availability of Results

Provisional data: 2 months after the accident Final data: 1 year after the reference year

National Definitions

Road accident (injury accident): Any accident involving at least one road motor vehicle in motion on a public road or square to which the public has access (excluding yards, industrial sites or vehicle depot of public transport enterprises), resulting in at least one injured or killed person. Accidents with only material damages are not included.

Person killed: Any person killed immediately or dying within 30 days as a result of an injury accident (This national definition applies since 01.01.1996)

Person injured: Any person who sustained an injury as result of an injury accident, and who normally needs medical treatment.

Seriously injured: Any person who sustained an injury as result of an injury accident, such as brain damages, mutilation, multiple injuries, which February result in lack of awareness or which are life-threatening.

Slightly injured: Any person injured who sustained minor and not life-threatening injuries.

Vehicle: For the purposes of road accidents statistics, vehicles include motor vehicles, trolleybuses, motorcycles, bicycles, motorbikes, agricultural and road making machines, animal and hand-drawn vehicles. Railway vehicles are excluded, unless the road accident involves one of the aforementioned types of vehicles and therefore, railway vehicles are considered vehicles.

Methodology

The questionnaires of the survey are filled in by the local Police Authorities and the local Port Authorities as well.

References

More information about road accidents is available on ELSTAT's website and more specifically at the link: $\underline{www.statistics.gr} > Statistical$ Themes > Health - Social protection > Accidents > Road Traffic Accidents.

It should be noted that previous press releases and time series are available on ELSTAT's website: www.statistics.gr