



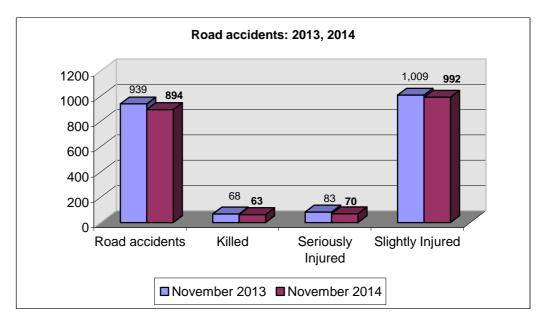
Piraeus, 30 January 2015

# **PRESS RELEASE**

## ROAD ACCIDENTS: November 2014

In November 2014 the road traffic accidents, which occurred in Greece resulting in injured or killed persons, decreased by 4.8% in comparison with the corresponding month of 2013 (894 road accidents in November 2014 against 939 road accidents in November 2013).

Among the casualties of the injury-causing accidents that occurred in November 2014, 63 persons were killed, 70 persons were seriously injured and 992 persons were slightly injured. In contrast, in November 2013 the corresponding figures were: 68 persons killed, 83 seriously injured and 1,009 slightly injured. Therefore, road accident casualties in November 2014 recorded a decrease by 7.4% for persons killed, by 15.7% for persons seriously injured and by 1.7% for persons slightly injured.



Contact: Social Statistics Division Justice and Public Order Statistics Section

D. Athanasopoulou

Tel : +30 213 1352767 Fax : +30 213 1352764

Region and Department	Road Accidents			Killed			Seriously Injured			Slightly Injured		
	2013	2014	%	2013	2014	%	2013	2014	%	2013	2014	%
Greece. total	939	894	-4.8%	68	63	-7.4%	83	70	-15.7%	1,009	992	-1.7%
Anatoliki Makedonia, Thraki (East Macedonia and Thrace)	35	32	-8.6%	4	5	25.0%	7	14	100.0%	37	35	-5.4%
Drama	7	8	14.3%	1	1		1	1		8	7	
Evros	10	11	10.0%	0	3		3	3		9	8	
Kavala	7	2	-71.4%	3	0		1	0		5	2	
Xanthi	6	6	0.0%	0	0		1	4		10	7	
Rodopi	5	5	0.0%	0	1		1	6		5	11	
Kentriki Makedonia (Central Macedonia)	183	196	7.1%	8	10	25.0%	3	4	33.3%	209	221	5.7%
Imathia	6	5	-16.7%	1	1		0	1		5	3	
Thessaloniki	150	179	19.3%	4	7		1	1		178	208	
Kilkis	6	2	-66.7%	0	1		0	0		8	1	
Pella	6	3	-50.0%	1	1		1	0		5	2	
Pieria	7	2	-71.4%	0	0		0	1		7	2	
Serres	2	3	50.0%	0	0		1	1		2	3	
Chalkidiki	6	2	-66.7%	2	0		0	0		4	2	
Dytiki Makedonia (West Macedonia)	9	3	-66.7%	0	2	-	4	1	-75.0%	6	1	-83.3%
Grevena	1	1	0.0%	0	0		1	0		0	1	
Kastoria	1	2	100.0%	0	2		0	1		2	0	
Kozani	6	0	-100.0%	0	0		2	0		4	0	
Florina	1	0	-100.0%	0	0		1	0		0	0	
lpeiros (Epirus)	9	10	11.1%	0	1	-	1	2	100.0%	14	13	-7.1%
Arta	2	0	-100.0%	0	0		1	0		3	0	
Thesprotia	4	4	0.0%	0	0		0	1		6	7	
Ioannina	2	4	100.0%	0	1		0	1		2	4	
Preveza	1	2	100.0%	0	0		0	0		3	2	
Thessalia (Thessaly)	25	21	-16.0%	7	7	0.0%	5	4	-20.0%	40	14	-65.0%
Karditsa	7	6	-14.3%	2	2		1	0		8	5	
Larisa	9	5	-44.4%	3	2		4	3		24	1	
Magnisia	7	4	-42.9%	2	2		0	0		5	2	
Trikala	2	6	200.0%	0	1		0	1		3	6	
Ionioi Nisoi (Ionian Islands)	7	9	28.6%	2	1	-50.0%	2	4	100.0%	3	9	200.0%
Zakynthos	2	1	-50.0%	0	0		1	1		1	2	
Kerkyra	1	7	600.0%	0	1		1	3		0	5	
Kefallinia	2	1	-50.0%	2	0		0	0		0	2	
Lefkada	2	0	-100.0%	0	0		0	0		2	0	

### Table 1. Road accidents and casualties, by region (NUTS 2) and department - November 2013 and 2014

Region and Department	Road Accidents			Killed			Seriously Injured			Slightly Injured		
	2013	2014	%	2013	2014	%	2013	2014	%	2013	2014	%
Dytiki Ellas (West Greece)	39	38	-2.6%	12	6	-50.0%	6	6	0.0%	28	36	28.6%
Aitolia, Akarnania	15	15	0.0%	7	4		4	4		7	13	
Achaia	16	13	-18.8%	3	2		1	2		16	10	
lleia	8	10	25.0%	2	0		1	0		5	13	
Sterea Ellas	29	37	27.6%	3	7	133.3%	7	4	-42.9%	30	37	23.3%
Voiotia	4	5	25.0%	1	3		0	1		4	3	
Evvoia	12	17	41.7%	2	2		3	1		12	18	
Evrytania	0	0	0.0%	0	0		0	0		0	0	
Fthiotida	7	11	57.1%	0	1		2	2		9	11	
Fokida	6	4	-33.3%	0	1		2	0		5	5	
Attiki (Attica)	537	468	-12.8%	16	11	-31.3%	26	9	-65.4%	585	555	-5.1%
Peloponnisos (Peloponnese)	38	42	10.5%	6	7	16.7%	7	9	28.6%	49	38	-22.4%
Argolida	9	10	11.1%	2	4		2	3		12	6	
Arkadia	4	6	50.0%	0	1		0	0		9	6	
Korinthia	10	17	70.0%	3	2		0	3		14	20	
Lakonia	6	4	-33.3%	0	0		3	2		4	2	
Messinia	9	5	-44.4%	1	0		2	1		10	4	
Voreio Aigaio (North Aegean)	3	8	166.7%	1	3	200.0%	1	0	-100.0%	1	8	700.0%
Lesvos	2	6	200.0%	1	2		1	0		0	7	
Samos	0	2	-	0	1		0	0		0	1	
Chios	1	0	-100.0%	0	0		0	0		1	0	
Notio Aigaio (South Aegean)	10	19	90.0%	4	2	-50.0%	6	7	16.7%	1	16	1500.0%
Dodekanisos	5	12	140.0%	3	2		2	5		1	8	
Kyklades	5	7	40.0%	1	0		4	2		0	8	
Kriti (Crete)	15	11	-26.7%	5	1	-80.0%	8	6	-25.0%	6	9	50.0%
Irakleio	7	6	-14.3%	2	1		5	5		3	4	
Lasithi	1	1	0.0%	0	0		1	0		0	1	
Rethymni	3	0	-100.0%	2	0		0	0		1	0	
Chania	4	4	0.0%	1	0		2	1		2	4	

#### Table 1. Continued

Table 2. Road accidents and casualties, for the period January - November of the years 2012, 2013 and 2014

	Janu	ary - Nover	Percentage Change			
Period:	2012	2013	2014	2013/2012	2014/2013	
Road accidents	11,304	11,109	10,839	-1.7	-2.4	
Killed	912	807	724	-11.5	-10.3	
Seriously injured	1,327	1,217	1,005	-8.3	-17.4	
Slightly injured	12,728	12,444	12,342	-2.2	-0.8	
Casualties-Total	14,055	13,661	13,347	-2.8	-2.3	



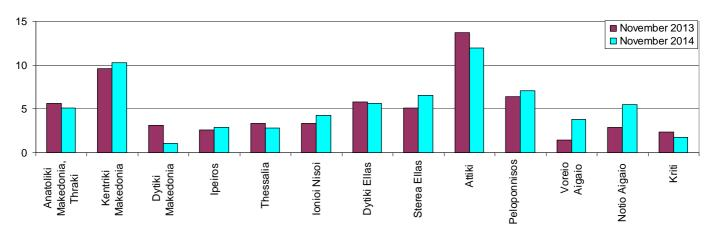
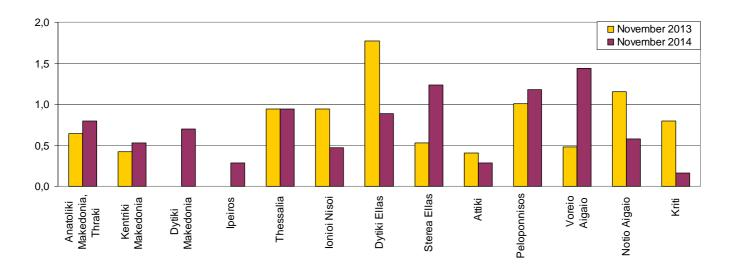
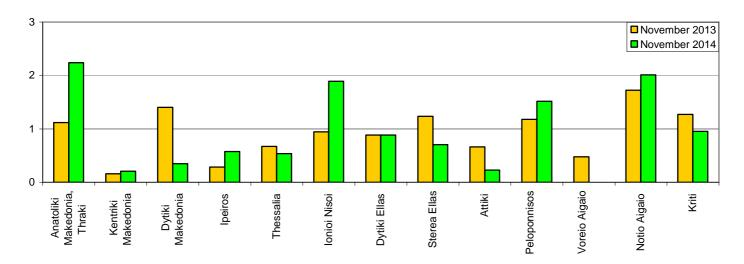
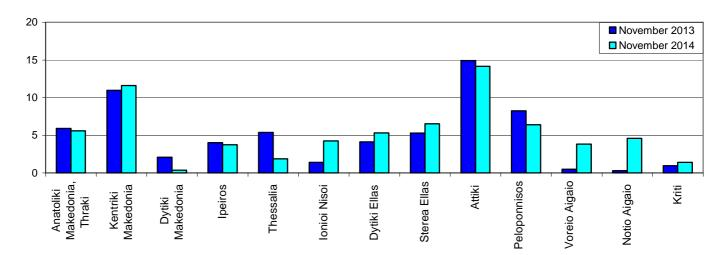


Diagram 2: Persons killed per 100,000 inhabitants



#### Diagram 3: Persons seriously injured per 100,000 inhabitants





#### Diagram 4: Persons slightly injured per 100,000 inhabitants

## **EXPLANATORY NOTES**

Survey on Road Accidents	The survey on road accidents is conducted on a monthly basis and it records, for each Department of Greece and for each month separately, the number of
	accidents by fatal and/or non-fatal accident, as well as the number of persons injured by categories (drivers, passengers, pedestrians). On a yearly basis, road accidents are further analyzed.
	The competent agencies for filling in/collecting the questionnaires on road accidents are the local Police Authorities and the local Port Authorities of Greece.
	The lower level of analysis for the place where an injury road accident occurred is the settlement (oikismos), which is described by a 8-digit geographic code. Data are collected on a monthly basis. The main variables are the following: place of accident, kind of road, casualties, conditions of road surface and type of road.
Legal basis	The Survey on Road Traffic Accidents is governed by Council Decision 93/704/EC.
Reference Period	01.11.2014 to 30.11.2014
Availability of Results	Provisional data: 2 months after the accident Final data: 1 year after the reference year
National Definitions	<b>Road accident</b> (injury accident): Any accident involving at least one road motor vehicle in motion on a public road or square to which the public has access (excluding yards, industrial sites or vehicle depot of public transport enterprises), resulting in at least one injured or killed person. Accidents with only material damages are not included.
	<b>Person killed:</b> Any person killed immediately or dying within 30 days as a result of an injury accident (This national definition applies since 01.01.1996)
	<b>Person injured:</b> Any person who sustained an injury as result of an injury accident, and who normally needs medical treatment.
	<b>Seriously injured:</b> Any person who sustained an injury as result of an injury accident, such as brain damages, mutilation, multiple injuries, which may result in lack of awareness or which are life-threatening.
	Slightly injured: Any person injured who sustained minor and not life-threatening injuries.
	<b>Vehicle</b> : For the purposes of road accidents statistics, vehicles include motor vehicles, trolleybuses, motorcycles, bicycles, motorbikes, agricultural and road making machines, animal and hand-drawn vehicles. Railway vehicles are excluded, unless the road accident involves one of the aforementioned types of vehicles and therefore, railway vehicles are considered vehicles.
Methodology	The questionnaires of the survey are filled in by the local Police Authorities and the local Port Authorities as well.
References	More information about road accidents is available on ELSTAT's website and more specifically at the link: <u>www.statistics.gr</u> > Statistical Themes > Health – Social protection > Accidents > Road Traffic Accidents.
	It should be noted that previous press releases and time series are available on ELSTAT's website: <u>www.statistics.gr</u>