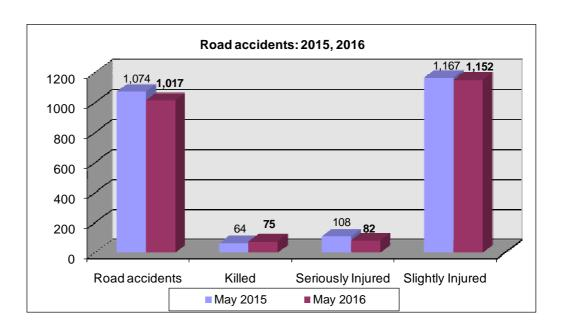
Piraeus, 29 July 2016

PRESS RELEASE

ROAD ACCIDENTS: May 2016

In May 2016 the road traffic accidents, which occurred in Greece resulting in injured or killed persons, decreased by 5.3% in comparison with the corresponding month of 2015 (1,017 road accidents in May 2016 against 1.074 road accidents in May 2015).

Among the casualties of the injury-causing accidents that occurred in May 2016, 75 persons were killed, 82 persons were seriously injured and 1,152 persons were slightly injured. In contrast, in May 2015 the corresponding figures were: 64 persons killed, 108 seriously injured and 1,167 slightly injured. Therefore, road accident casualties in May 2016 recorded an increase by 17.2% for persons killed, a decrease by 24.1% for persons seriously injured and a decrease by 1.3% for persons slightly injured.



Contact: Social Statistics Division Justice and Public Order Statistics Section

D. Athanasopoulou Tel: +30 213 1352767 Fax: +30 213 1352764

Table 1. Road accidents and casualties, by region (NUTS 2) and department - May 2015 and 2016

Degion and Degetters	Road Accidents			Killed			Seriously Injured			Slightly Injured		
Region and Department	2015	2016	%	2015	2016	%	2015	2016	%	2015	2016	%
Greece total	1,074	1,017	-5.3%	64	75	17.2%	108	82	-24.1%	1,167	1,152	-1.3%
Anatoliki Makedonia, Thraki (East Macedonia and Thrace)	57	40	-29.8%	3	6	100.0%	11	8	-27.3%	67	42	-37.3%
Drama	10	12	20.0%	0	1		0	1		16	11	
Evros	12	10	-16.7%	1	1		3	1		12	11	
Kavala	16	9	-43.8%	2	1		4	2		16	8	
Xanthi	9	5	-44.4%	0	3		2	4		9	4	
Rodopi	10	4	-60.0%	0	0		2	0		14	8	
Kentriki Makedonia (Central Macedonia)	195	242	24.1%	10	14	40.0%	11	11	0.0%	220	293	33.2%
Imathia	6	13	116.7%	0	4		1	3		5	15	
Thessaloniki	168	200	19.0%	8	2		6	7		192	244	
Kilkis	4	7	75.0%	1	0		0	1		5	10	
Pella	4	8	100.0%	0	3		0	0		6	8	
Pieria	2	1	-50.0%	0	0		1	0		1	1	
Serres	3	6	100.0%	0	3		2	0		1	7	
Chalkidiki	8	7	-12.5%	1	2		1	0		10	8	
Dytiki Makedonia (West Macedonia)	7	7	0.0%	3	1	-66.7%	2	0	-100.0%	4	8	100.0%
Grevena	3	1	-66.7%	1	1		2	0		1	0	
Kastoria	0	0	0.0%	0	0		0	0		0	0	
Kozani	3	6	100.0%	2	0		0	0		2	8	
Florina	1	0	-100.0%	0	0		0	0		1	0	
lpeiros (Epirus)	11	13	18.2%	1	4	300.0%	2	4	100.0%	13	12	-7.7%
Arta	1	3	200.0%	0	3		0	1		1	3	
Thesprotia	5	3	-40.0%	1	0		0	0		5	3	
Ioannina	4	6	50.0%	0	1		1	2		7	6	
Preveza	1	1	0.0%	0	0		1	1		0	0	
Thessalia (Thessaly)	25	15	-40.0%	1	3	200.0%	7	5	-28.6%	23	11	-52.2%
Karditsa	9	5	-44.4%	0	3		5	0		8	4	
Larisa	11	7	-36.4%	0	0		0	3		13	6	
Magnisia	3	1	-66.7%	0	0		2	1		1	0	
Trikala	2	2	0.0%	1	0		0	1		1	1	
Ionioi Nisoi (Ionian Islands)	16	16	0.0%	2	1	-50.0%	4	0	-100.0%	17	17	0.0%
Zakynthos	3	1	-66.7%	0	0		0	0		5	1	
Kerkyra	7	11	57.1%	1	1		3	0		6	12	
Kefallinia	3	3	0.0%	1	0		0	0		2	3	
Lefkada	3	1	-66.7%	0	0		1	0		4	1	

Table 1. Continued

Region and Department	Road Accidents			Killed			Seriously Injured			Slightly Injured		
	2015	2016	%	2015	2016	%	2015	2016	%	2015	2016	%
Dytiki Ellas (West Greece)	45	43	-4.4%	7	5	-28.6%	7	6	-14.3%	38	56	47.4%
Aitolia, Akarnania	11	9	-18.2%	1	0		2	0		9	14	
Achaia	25	21	-16.0%	3	2		2	4		23	27	
lleia	9	13	44.4%	3	3		3	2		6	15	
Sterea Ellas	45	28	-37.8%	8	5	-37.5%	3	3	0.0%	43	25	-41.9%
Voiotia	10	3	-70.0%	2	0		1	0		11	4	
Evvoia	22	10	-54.5%	5	1		0	2		20	9	
Evrytania	0	1	-	0	0		0	1		0	0	
Fthiotida	9	9	0.0%	1	3		0	0		10	8	
Fokida	4	5	25.0%	0	1		2	0		2	4	
Attiki (Attica)	555	497	-10.5%	14	17	21.4%	27	20	-25.9%	625	577	-7.7%
Peloponnisos (Peloponnese)	52	56	7.7%	5	9	80.0%	7	8	14.3%	64	58	-9.4%
Argolida	8	5	-37.5%	0	0		2	0		15	7	
Arkadia	7	6	-14.3%	2	0		1	1		8	8	
Korinthia	18	19	5.6%	0	4		2	3		18	18	
Lakonia	5	11	120.0%	1	2		0	4		4	8	
Messinia	14	15	7.1%	2	3		2	0		19	17	
Voreio Aigaio (North Aegean)	7	11	57.1%	1	1	0.0%	3	7	133.3%	8	7	-12.5%
Lesvos	4	7	75.0%	0	1		2	4		2	6	
Samos	1	3	200.0%	0	0		0	2		2	1	
Chios	2	1	-50.0%	1	0		1	1		4	0	
Notio Aigaio (South Aegean)	39	28	-28.2%	2	3	50.0%	20	6	-70.0%	31	26	-16.1%
Dodekanisos	23	12	-47.8%	0	2		7	2		21	11	
Kyklades	16	16	0.0%	2	1		13	4		10	15	
Kriti (Crete)	20	21	5.0%	7	6	-14.3%	4	4	0.0%	14	20	42.9%
Irakleio	11	8	-27.3%	3	3		2	2		9	6	
Lasithi	2	2	0.0%	2	0		0	0		1	2	
Rethymni	1	5	400.0%	0	1		0	0		2	9	
Chania	6	6	0.0%	2	2		2	2		2	3	

Table 2. Road accidents and casualties, for the period January - May of the years 2014, 2015 and 2016

Period:	Ja	nuary - Ma	Percentage Change				
	2014	2015	2016	2015/2014	2016/2015		
Road accidents	4,587	4,285	4,547	-6.6	6.1		
Killed	274	297	321	8.4	8.1		
Seriously injured	371	405	339	9.2	-16.3		
Slightly injured	5,247	4,692	4,998	-10.6	6.5		
Casualties-Total	5,618	5,097	5,337	-9.3	4.7		

Diagram 1: Road accidents per 100,000 inhabitants

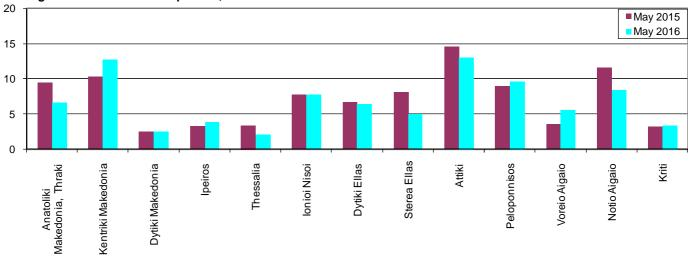


Diagram 2: Persons killed per 100,000 inhabitants

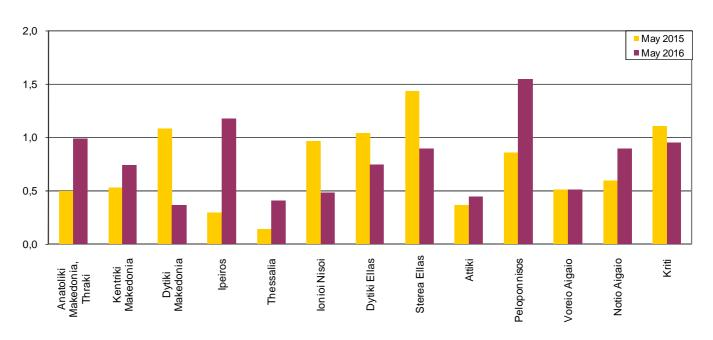


Diagram 3: Persons seriously injured per 100,000 inhabitants

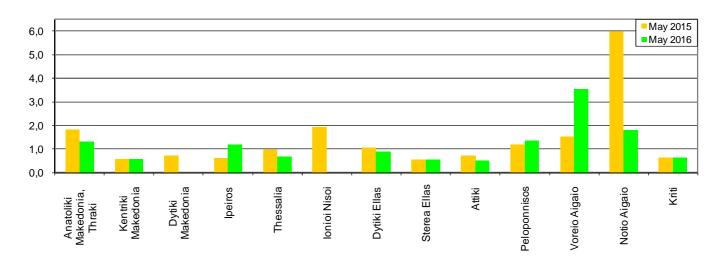
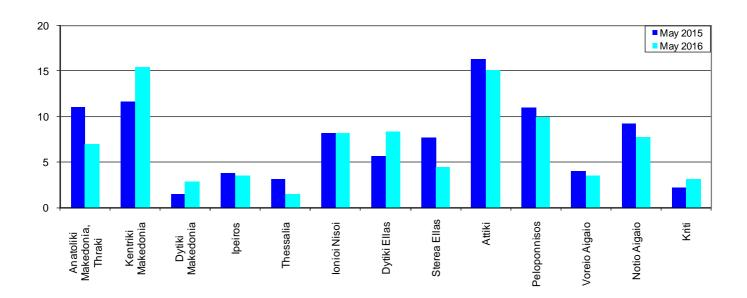


Diagram 4: Persons slightly injured per 100,000 inhabitants



EXPLANATORY NOTES

Survey on Road Accidents

The survey on road accidents is conducted on a monthly basis and it records, for each Department of Greece and for each month separately, the number of accidents by fatal and/or non-fatal accident, as well as the number of persons injured by categories (drivers, passengers, pedestrians). On a yearly basis, road accidents are further analyzed.

The competent agencies for filling in/collecting the questionnaires on road accidents are the local Police Authorities and the local Port Authorities of Greece.

The lower level of analysis for the place where an injury road accident occurred is the settlement (oikismos), which is described by a 8-digit geographic code. Data are collected on a monthly basis.

The main variables are the following: place of accident, kind of road, casualties, conditions of road surface and type of road.

Legal basis

The Survey on Road Traffic Accidents is governed by Council Decision 93/704/EC.

Reference Period

01.05.2016 to 31.05.2016

Availability of Results Provisional data: 2 months after the accident Final data: 1 year after the reference year

National Definitions

Road accident (injury accident): Any accident involving at least one road motor vehicle in motion on a public road or square to which the public has access (excluding yards, industrial sites or vehicle depot of public transport enterprises), resulting in at least one injured or killed person. Accidents with only material damages are not included.

Person killed: Any person killed immediately or dying within 30 days as a result of an injury accident (This national definition applies since 01.01.1996)

Person injured: Any person who sustained an injury as result of an injury accident, and who normally needs medical treatment.

Seriously injured: Any person who sustained an injury as result of an injury accident, such as brain damages, mutilation, multiple injuries, which may result in lack of awareness or which are life-threatening.

Slightly injured: Any person injured who sustained minor and not life-threatening injuries.

Vehicle: For the purposes of road accidents statistics, vehicles include motor vehicles, trolleybuses, motorcycles, bicycles, motorbikes, agricultural and road making machines, animal and hand-drawn vehicles. Railway vehicles are excluded, unless the road accident involves one of the aforementioned types of vehicles and therefore, railway vehicles are considered vehicles.

Methodology

The questionnaires of the survey are filled in by the local Police Authorities and the local Port Authorities as well.

References

More information about road accidents is available on ELSTAT's website and more specifically at the link: www.statistics.gr > Population & Social Conditions > Accidents > Road Traffic Accidents.

It should be noted that previous press releases and time series are available on ELSTAT's website: www.statistics.gr