



HELLENIC STATISTICAL AUTHORITY

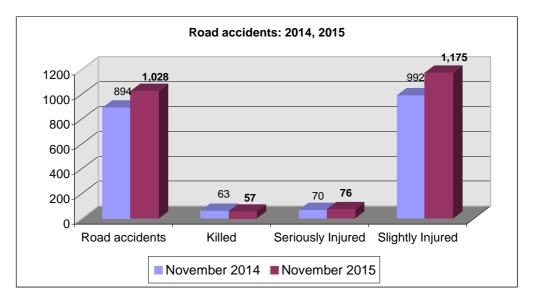
Piraeus, 29 January 2016

PRESS RELEASE

ROAD ACCIDENTS: November 2015

In November 2015 the road traffic accidents, which occurred in Greece resulting in injured or killed persons, increased by 15.0% in comparison with the corresponding month of 2014 (1,028 road accidents in November 2015 against 894 road accidents in November 2014).

Among the casualties of the injury-causing accidents that occurred in November 2015, 57 persons were killed, 76 persons were seriously injured and 1,175 persons were slightly injured. In contrast, in November 2014 the corresponding figures were: 63 persons killed, 70 seriously injured and 992 slightly injured. Therefore, road accident casualties in November 2015 recorded a decrease by 9.5% for persons killed, an increase by 8.6% for persons seriously injured and an increase by 18.4% for persons slightly injured.



Contact: Social Statistics Division Justice and Public Order Statistics Section

D. Athanasopoulou Tel : +30 213 1352767 Fax : +30 213 1352764

Region and Department	Road Accidents			Killed			Seriously Injured			Slightly Injured		
	2014	2015	%	2014	2015	%	2014	2015	%	2014	2015	%
Greece total	894	1,028	15.0%	63	57	-9.5%	70	76	8.6%	992	1,175	18.4%
Anatoliki Makedonia, Thraki (East Macedonia and Thrace)	32	33	3.1%	5	4	-20.0%	14	5	-64.3%	35	35	0.0%
Drama	8	4	-50.0%	1	1		1	0		7	8	
Evros	11	6	-45.5%	3	0		3	1		8	7	
Kavala	2	8	300.0%	0	1		0	2		2	6	
Xanthi	6	10	66.7%	C	2		4	1		7	8	
Rodopi	5	5	0.0%	1	0		6	1		11	6	
Kentriki Makedonia (Central Macedonia)	196	227	15.8%	10	9	-10.0%	4	6	50.0%	221	282	27.6%
Imathia	5	2	-60.0%	1	0		1	0		3	4	
Thessaloniki	179	202	12.8%	7	7		1	3		208	248	
Kilkis	2	3	50.0%	1	0		0	0		1	5	
Pella	3	5	66.7%	1	0		0	1		2	10	
Pieria	2	2	0.0%	0	1		1	2		2	1	
Serres	3	6	100.0%	C	1		1	0		3	7	
Chalkidiki	2	7	250.0%	C	0		0	0		2	7	
Dytiki Makedonia (West Macedonia)	3	8	166.7%	2	2	0.0%	1	3	200.0%	1	7	600.0%
Grevena	1	0	-100.0%	0	0		0	0		1	0	
Kastoria	2	2	0.0%	2	1		1	1		0	0	
Kozani	0	5	-	· C	1		0	2		0	5	
Florina	0	1	-	C	0		0	0		0	2	
lpeiros (Epirus)	10	11	10.0%	1	2	100.0%	2	2	0.0%	13	10	-23.1%
Arta	0	3	-	· 0	0		0	2		0	3	
Thesprotia	4	5	25.0%	C	1		1	0		7	4	
Ioannina	4	2	-50.0%	1	0		1	0		4	3	
Preveza	2	1	-50.0%	C	1		0	0		2	0	
Thessalia (Thessaly)	21	18	-14.3%	7	1	-85.7%	4	2	-50.0%	14	21	50.0%
Karditsa	6	7	16.7%	2	0		0	0		5	7	
Larisa	5	6	20.0%	2	0		3	1		1	9	
Magnisia	4	3	-25.0%	2	0		0	0		2	3	
Trikala	6	2	-66.7%	1	1		1	1		6	2	
Ionioi Nisoi (Ionian Islands)	9	4	-55.6%	1	2	100.0%	4	1	-75.0%	9	1	-88.9%
Zakynthos	1	2	100.0%	C	2		1	0		2	0	
Kerkyra	7	0	-100.0%	1	0		3	0		5	0	
Kefallinia	1	1	0.0%	0	0		0	1		2	0	
Lefkada	0	1	-	· 0	0		0	0		0	1	

Table 1. Road accidents and casualties, by region (NUTS 2) and department - November 2014 and 2015

Region and Department	Road Accidents			Killed			Seriously Injured			Slightly Injured		
	2014	2015	%	2014	2015	%	2014	2015	%	2014	2015	%
Dytiki Ellas (West Greece)	38	47	23.7%	6	4	-33.3%	6	5	-16.7%	36	53	47.2%
Aitolia, Akarnania	15	14	-6.7%	4	0		4	2		13	14	
Achaia	13	19	46.2%	2	2		2	0		10	24	
lleia	10	14	40.0%	0	2		0	3		13	15	
Sterea Ellas	37	28	-24.3%	7	5	-28.6%	4	4	0.0%	37	35	-5.4%
Voiotia	5	5	0.0%	3	0		1	1		3	10	
Evvoia	17	9	-47.1%	2	1		1	1		18	13	
Evrytania	0	2	-	0	1		0	0		0	1	
Fthiotida	11	10	-9.1%	1	2		2	2		11	10	
Fokida	4	2	-50.0%	1	1		0	0		5	1	
Attiki (Attica)	468	576	23.1%	11	20	81.8%	9	21	133.3%	555	662	19.3%
Peloponnisos (Peloponnese)	42	48	14.3%	7	4	-42.9%	9	13	44.4%	38	50	31.6%
Argolida	10	7	-30.0%	4	1		3	1		6	10	
Arkadia	6	8	33.3%	1	1		0	0		6	10	
Korinthia	17	23	35.3%	2	1		3	9		20	22	
Lakonia	4	6	50.0%	0	1		2	3		2	4	
Messinia	5	4	-20.0%	0	0		1	0		4	4	
Voreio Aigaio (North Aegean)	8	4	-50.0%	3	0	-100.0%	0	2	-	8	4	-50.0%
Lesvos	6	4	-33.3%	2	0		0	2		7	4	
Samos	2	0	-100.0%	1	0		0	0		1	0	
Chios	0	0	0.0%	0	0		0	0		0	0	
Notio Aigaio (South Aegean)	19	14	-26.3%	2	3	50.0%	7	9	28.6%	16	8	-50.0%
Dodekanisos	12	9	-25.0%	2	3		5	4		8	2	
Kyklades	7	5	-28.6%	0	0		2	5		8	6	
Kriti (Crete)	11	10	-9.1%	1	1	0.0%	6	3	-50.0%	9	7	-22.2%
Irakleio	6	1	-83.3%	1	0		5	1		4	1	
Lasithi	1	1	0.0%	0	0		0	0		1	1	
Rethymni	0	1	-	0	0		0	0		0	1	
Chania	4	7	75.0%	0	1		1	2		4	4	

Table 1. Continued

Table 2. Road accidents and casualties, for the period January - November of the years 2013, 2014 and 2015

	Janu	ary - Nover	Percentage Change			
Period:	2013	2014	2015	2014/2013	2015/2014	
Road accidents	11,109	10,839	10,454	-2.4	-3.6	
Killed	807	724	729	-10.3	0.7	
Seriously injured	1,217	1,005	1,008	-17.4	0.3	
Slightly injured	12,444	12,342	11,685	-0.8	-5.3	
Casualties-Total	13,661	13,347	12,693	-2.3	-4.9	



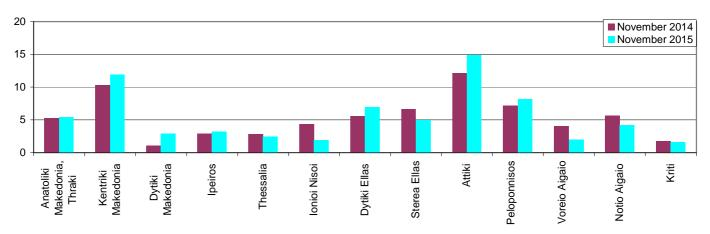
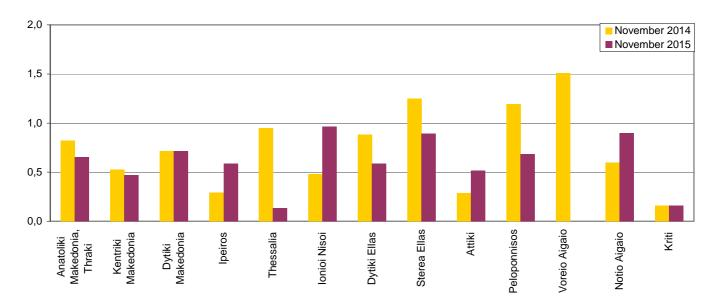


Diagram 2: Persons killed per 100,000 inhabitants



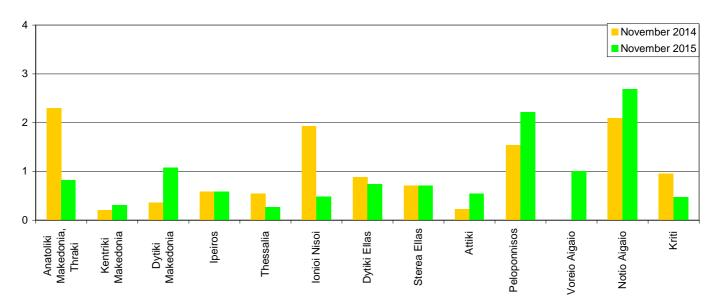


Diagram 3: Persons seriously injured per 100,000 inhabitants

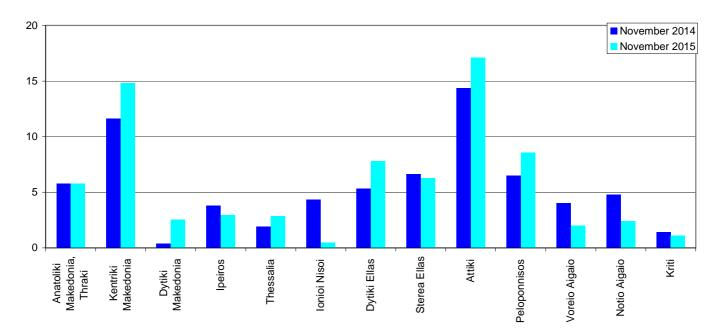


Diagram 4: Persons slightly injured per 100,000 inhabitants

EXPLANATORY NOTES

	EXPLANATORY NOTES
Survey on Road Accidents	The survey on road accidents is conducted on a monthly basis and it records, for each Department of Greece and for each month separately, the number of accidents by fatal and/or non-fatal accident, as well as the number of persons injured by categories (drivers, passengers, pedestrians). On a yearly basis, road accidents are further analyzed. The competent agencies for filling in/collecting the questionnaires on road
	accidents are the local Police Authorities and the local Port Authorities of Greece.
	The lower level of analysis for the place where an injury road accident occurred is the settlement (oikismos), which is described by a 8-digit geographic code. Data are collected on a monthly basis. The main variables are the following: place of accident, kind of road, casualties, conditions of road surface and type of road.
Legal basis	The Survey on Road Traffic Accidents is governed by Council Decision 93/704/EC.
Reference Period	01.11.2015 to 30.11.2015
Availability of Results	Provisional data: 2 months after the accident Final data: 1 year after the reference year
National Definitions	Road accident (injury accident): Any accident involving at least one road motor vehicle in motion on a public road or square to which the public has access (excluding yards, industrial sites or vehicle depot of public transport enterprises), resulting in at least one injured or killed person. Accidents with only material damages are not included.
	Person killed: Any person killed immediately or dying within 30 days as a result of an injury accident (This national definition applies since 01.01.1996)
	Person injured: Any person who sustained an injury as result of an injury accident, and who normally needs medical treatment.
	Seriously injured: Any person who sustained an injury as result of an injury accident, such as brain damages, mutilation, multiple injuries, which may result in lack of awareness or which are life-threatening.
	Slightly injured: Any person injured who sustained minor and not life-threatening injuries.
	Vehicle : For the purposes of road accidents statistics, vehicles include motor vehicles, trolleybuses, motorcycles, bicycles, motorbikes, agricultural and road making machines, animal and hand-drawn vehicles. Railway vehicles are excluded, unless the road accident involves one of the aforementioned types of vehicles and therefore, railway vehicles are considered vehicles.
Methodology	The questionnaires of the survey are filled in by the local Police Authorities and the local Port Authorities as well.
References	More information about road accidents is available on ELSTAT's website and more specifically at the link: <u>www.statistics.gr</u> > Population & Social Conditions > Accidents > Road Traffic Accidents.
	It should be noted that previous press releases and time series are available on ELSTAT's website: <u>www.statistics.gr</u>