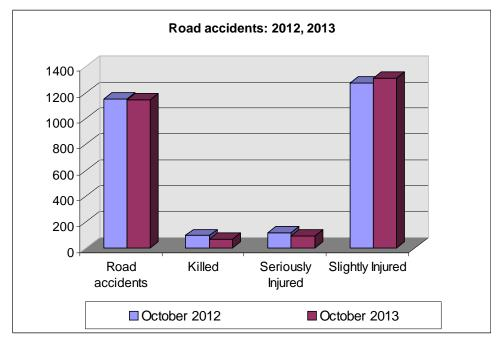
Piraeus, 31 December 2013

PRESS RELEASE

ROAD ACCIDENTS: October 2013

In October 2013 the road traffic accidents, which occurred in Greece resulting in injured or killed persons, decreased by 0.5 % in comparison with the corresponding month of 2012 (1,145 road accidents in October 2013 against 1,151 road accidents in October 2012).

Among the casualties of the injury-causing accidents that occurred in October 2013, 69 persons were killed, 93 persons were seriously injured and 1,315 persons were slightly injured. In contrast, in October 2012 the corresponding figures were: 97 persons killed, 118 seriously injured and 1,276 slightly injured. Therefore, road accident casualties in October 2013 recorded a decrease by 28.9% for persons killed, by 21.2% for persons seriously injured and an increase by 3.1% for persons slightly injured.



Contact: Social Statistics Division Justice and Public Order Statistics Section

K. Theodoraki

Tel : +30 213 1352771 Fax : +30 213 1352764

Table 1. Road accidents and casualties, by region (NUTS 2) and department - October 2012 and 2013

Region and Department	Road Accidents			Killed			Seriously Injured			Slightly Injured		
	2012	2013	%	2012	2013	%	2012	2013	%	2012	2013	%
Greece, total	1,151	1,145	-0.5%	97	69	-28.9%	118	93	-21.2%	1,276	1,315	3.1%
Anatoliki Makedonia, Thraki (East Macedonia and Thrace)	48	37	-22.9%	4	6	50.0%	11	5	-54.5%	41	39	-4.9%
Drama	6	5	-16.7%	0	1		2	0		5	5	1
Evros	10	7	-30.0%	0	0		1	0		12	10	1
Kavala	11	9	-18.2%	1	2		5	3		5	6	1
Xanthi	13	9	-30.8%	3	2		1	0		13	9	1
Rodopi	8	7	-12.5%	0	1		2	2		6	9	1
Kentriki Makedonia (Central Macedonia)	207	236	14.0%	18	8	-55.6%	11	5	-54.5%	241	293	21.6%
Imathia	9	4	-55.6%	2	0		0	0		11	7	1
Thessaloniki	169	205	21.3%	11	4		5	3		205	257	
Kilkis	5	6	20.0%	0	1		0	0		7	5	
Pella	2	5	150.0%	0	2		0	0		2	4	
Pieria	5	2	-60.0%	1	0		1	1		5	1	
Serres	10	10	0.0%	3	1		2	1		6	10	
Chalkidiki	7	4	-42.9%	1	0		3	0		5	9	1
Dytiki Makedonia (West Macedonia)	14	4	-71.4%	1	1	0.0%	0	0	0.0%	16	6	-62.5%
Grevena	2	0	-100.0%	0	0		0	0		2	0	
Kastoria	0	1	-	0	0		0	0		0	2	
Kozani	11	3	-72.7%	1	1		0	0		13	4	
Florina	1	0	-100.0%	0	0		0	0		1	0	
Ipeiros (Epirus)	18	10	-44.4%	2	6	200.0%	9	5	-44.4%	25	8	-68.0%
Arta	2	2	0.0%	0	0		1	1		7	2	
Thesprotia	7	2	-71.4%	0	0		5	0		4	3	
Ioannina	7	3	-57.1%	2	3		2	3		9	2	
Preveza	2	3	50.0%	0	3		1	1		5	1	1
Thessalia (Thessaly)	37	28	-24.3%	8	4	-50.0%	10	6	-40.0%	33	37	12.1%
Karditsa	7	13	85.7%	3	1		1	3		8	11	
Larisa	10	9	-10.0%	2	1		3	2		7	14	
Magnisia	9	3	-66.7%	0	0		4	1		7	11	
Trikala	11	3	-72.7%	3	2		2	0		11	1	
Ionioi Nisoi (Ionian Islands)	20	12	-40.0%	5	4	-20.0%	2	3	50.0%	17	7	-58.8%
Zakynthos	4	0	-100.0%	1	0		2	0		1	0	
Kerkyra	11	7	-36.4%	4	2		0	3		9	4	
Kefallinia	2	2	0.0%	0	0		0	0		4	2	
Lefkada	3	3	0.0%	0	2		0	0		3	1	

Table 1. Continued

Region and Department	Road Accidents			Killed			Seriously Injured			Slightly Injured		
	2012	2013	%	2012	2013	%	2012	2013	%	2012	2013	%
Dytiki Ellas (West Greece)	42	44	4.8%	3	4	33.3%	10	9	-10.0%	45	51	13.3%
Aitolia, Akarnania	16	19	18.8%	1	3		4	5		22	20	
Achaia	16	14	-12.5%	0	0		3	3		16	16	
lleia	10	11	10.0%	2	1		3	1		7	15	
Sterea Ellas	40	51	27.5%	7	9	28.6%	2	6	200.0%	41	61	48.8%
Voiotia	10	12	20.0%	2	3		0	1		12	17	
Evvoia	15	15	0.0%	3	4		0	0		15	21	
Evrytania	0	2	-	0	0		0	2		0	0	
Fthiotida	11	15	36.4%	2	1		2	3		10	15	
Fokida	4	7	75.0%	0	1		0	0		4	8	
Attiki (Attica)	611	612	0.2%	31	13	-58.1%	37	33	-10.8%	706	701	-0.7%
Peloponnisos (Peloponnese)	42	48	14.3%	4	2	-50.0%	5	9	80.0%	48	48	0.0%
Argolida	10	5	-50.0%	0	0		1	1		9	6	
Arkadia	6	9	50.0%	0	0		0	3		9	8	
Korinthia	12	18	50.0%	2	2		2	3		14	17	
Lakonia	8	4	-50.0%	1	0		1	1		8	4	
Messinia	6	12	100.0%	1	0		1	1		8	13	
Voreio Aigaio (North Aegean)	11	8	-27.3%	0	2	-	3	2	-33.3%	11	5	-54.5%
Lesvos	8	3	-62.5%	0	0		2	1		9	2	
Samos	0	2	-	0	2		0	0		0	0	
Chios	3	3	0.0%	0	0		1	1		2	3	
Notio Aigaio (South Aegean)	38	21	-44.7%	10	2	-80.0%	10	6	-40.0%	33	21	-36.4%
Dodekanisos	28	10	-64.3%	6	2		8	3		25	9	
Kyklades	10	11	10.0%	4	0		2	3		8	12	
Kriti (Crete)	23	34	47.8%	4	8	100.0%	8	4	-50.0%	19	38	100.0%
Irakleio	9	12	33.3%	1	0		4	3		10	15	
Lasithi	0	4	-	0	2		0	1		0	1	
Rethymni	2	4	100.0%	0	1		1	0		1	3	
Chania	12	14	16.7%	3	5		3	0		8	19	

Table 2. Road accidents and casualties, for the period January - October of the years 2011, 2012 and 2013

Period:	Jan	uary - Octo	Percentage Change				
	2011	2012	2013	2012/2011	2013/2012		
Road accidents	11,472	10,295	10,170	-10.3	-1.2		
Killed	910	839	739	-7.8	-11.9		
Seriously injured	1,424	1,218	1,134	-14.5	-6.9		
Slightly injured	12,628	11,590	11,435	-8.2	-1.3		
Casualties-Total	14,052	12,808	12,569	-8.9	-1.9		

Diagram 1: Road accidents per 100,000 inhabitants

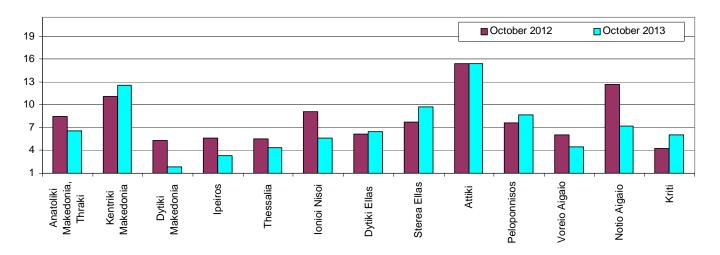


Diagram 2: Persons killed per 100,000 inhabitants

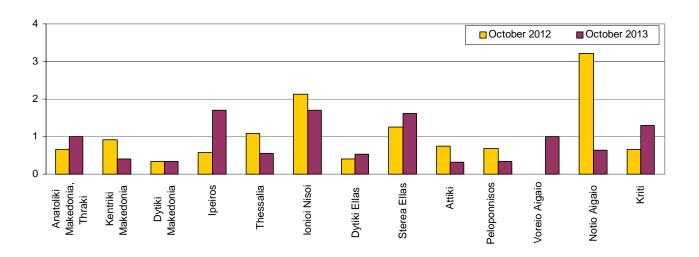


Diagram 3: Persons seriously injured per 100,000 inhabitants

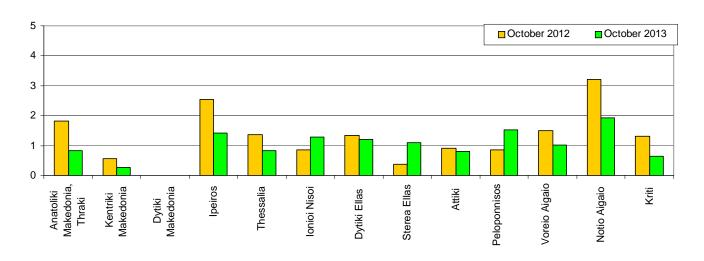
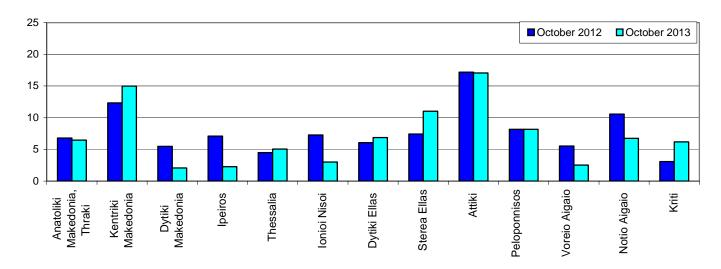


Diagram 4: Persons slightly injured per 100,000 inhabitants



EXPLANATORY NOTES

Survey on Road Accidents

The survey on road accidents is conducted on a monthly basis and it records, for each Department of Greece and for each month separately, the number of accidents by fatal and/or non-fatal accident, as well as the number of persons injured by categories (drivers, passengers, pedestrians). On a yearly basis, road accidents are further analyzed.

The competent agencies for filling in/collecting the questionnaires on road accidents are the local Police Authorities and the local Port Authorities of Greece.

The lower level of analysis for the place where an injury road accident occurred is the settlement (oikismos), which is described by a 8-digit geographic code. Data are collected on a monthly basis.

The main variables are the following: place of accident, kind of road, casualties, conditions of road surface and type of road.

Legal basis

The Survey on Road Traffic Accidents is governed by Council Decision 93/704/EC.

Reference Period

01.10.2013 to 31.10.2013

Availability of Results Provisional data: 2 months after the accident Final data: 1 year after the reference year

National Definitions

Road accident (injury accident): Any accident involving at least one road motor vehicle in motion on a public road or square to which the public has access (excluding yards, industrial sites or vehicle depot of public transport enterprises), resulting in at least one injured or killed person. Accidents with only material damages are not included.

Person killed: Any person killed immediately or dying within 30 days as a result of an injury accident (This national definition applies since 01.01.1996)

Person injured: Any person who sustained an injury as result of an injury accident, and who normally needs medical treatment.

Seriously injured: Any person who sustained an injury as result of an injury accident, such as brain damages, mutilation, multiple injuries, which October result in lack of awareness or which are life-threatening.

Slightly injured: Any person injured who sustained minor and not life-threatening injuries.

Vehicle: For the purposes of road accidents statistics, vehicles include motor vehicles, trolleybuses, motorcycles, bicycles, motorbikes, agricultural and road making machines, animal and hand-drawn vehicles. Railway vehicles are excluded, unless the road accident involves one of the aforementioned types of vehicles and therefore, railway vehicles are considered vehicles.

Methodology

The questionnaires of the survey are filled in by the local Police Authorities and the local Port Authorities as well.

References

More information about road accidents is available on ELSTAT's website and more specifically at the link: www.statistics.gr > Statistical Themes > Health - Social protection > Accidents > Road Traffic Accidents.

It should be noted that previous press releases and time series are available on ELSTAT's website: www.statistics.gr