

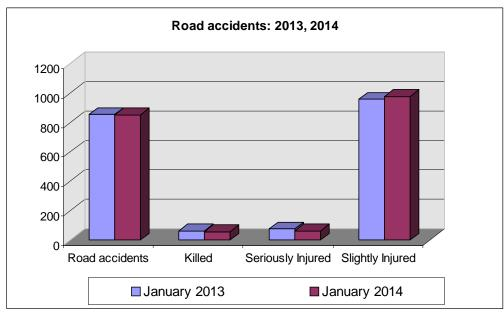
Piraeus, 31 March 2014

PRESS RELEASE

ROAD ACCIDENTS: January 2014

In January 2014 the road traffic accidents, which occurred in Greece resulting in injured or killed persons, decreased by 0.5% in comparison with the corresponding month of 2013 (853 road accidents in January 2014 against 857 road accidents in January 2013).

Among the casualties of the injury-causing accidents that occurred in January 2014, 58 persons were killed, 63 persons were seriously injured and 979 persons were slightly injured. In contrast, in January 2013 the corresponding figures were: 64 persons killed, 77 seriously injured and 959 slightly injured. Therefore, road accident casualties in January 2014 recorded a decrease by 9.4% for persons killed, by 18.2% for persons seriously injured and an increase by 2.1% for persons slightly injured.



Contact: Social Statistics Division Justice and Public Order Statistics Section

K. Theodoraki

Tel : +30 213 1352771 Fax : +30 213 1352764

Table 1. Road accidents and casualties, by region (NUTS 2) and department - January 2013 and 2014

Region and Department	Road Accidents			Killed			Seriously Injured			Slightly Injured		
Region and Department	2013	2014	%	2013	2014	%	2013	2014	%	2013	2014	%
Greece, total	857	853	-0.5%	64	58	-9.4%	77	63	-18.2%	959	979	2.1%
Anatoliki Makedonia, Thraki (East Macedonia and Thrace)	29	31	6.9%	2	2	0.0%	2	6	200.0%	36	32	-11.1%
Drama	7	5	-28.6%	0	0		0	2		7	5	
Evros	4	7	75.0%	0	0		1	1		4	8	
Kavala	8	9	12.5%	1	1		0	1		12	8	
Xanthi	5	4	-20.0%	0	0		1	1		7	3	
Rodopi	5	6	20.0%	1	1		0	1		6	8	
Kentriki Makedonia (Central Macedonia)	146	183	25.3%	12	12	0.0%	6	13	116.7%	184	240	30.4%
Imathia	14	8	-42.9%	2	0		4	1		38	10	
Thessaloniki	121	154	27.3%	8	9		3	9		155	206	
Kilkis	3	7	133.3%	0	0		0	1		3	12	
Pella	7	3	-57.1%	1	1		0	0		14	2	
Pieria	4	5	25.0%	0	1		1	2		5	2	
Serres	5	3	-40.0%	2	0		2	0		2	4	
Chalkidiki	6	3	-50.0%	1	1		0	0		5	4	
Dytiki Makedonia (West Macedonia)	11	6	-45.5%	0	1	-	0	0	0.0%	14	5	-64.3%
Grevena	2	1	-50.0%	0	0		0	0		3	1	
Kastoria	2	4	100.0%	0	0		0	0		2	4	
Kozani	7	1	-85.7%	0	1		0	0		9	0	
Florina	0	0	0.0%	0	0		0	0		0	0	
lpeiros (Epirus)	10	10	0.0%	2	2	0.0%	1	7	600.0%	11	4	-63.6%
Arta	1	2	100.0%	0	1		0	5		1	0	
Thesprotia	3	3	0.0%	0	0		0	1		4	2	
Ioannina	4	5	25.0%	2	1		0	1		2	2	
Preveza	2	0	-100.0%	0	0		1	0		4	0	
Thessalia (Thessaly)	13	13	0.0%	4	2	-50.0%	5	1	-80.0%	13	14	7.7%
Karditsa	3	2	-33.3%	0	0		0	0		5	3	
Larisa	6	7	16.7%	4	2		3	1		6	4	
Magnisia	4	1	-75.0%	0	0		2	0		2	1	
Trikala	0	3	-	0	0		0	0		0	6	
lonioi Nisoi (Ionian Islands)	10	3	-70.0%	0	2	-	0	0	0.0%	12	2	-83.3%
Zakynthos	3	0	-100.0%	0	0		0	0		3	0	
Kerkyra	3	2	-33.3%	0	1		0	0		5	1	
Kefallinia	2	1	-50.0%	0	1		0	0		2	1	
Lefkada	2	0	-100.0%	0	0		0	0		2	0	

Table 1. Continued

Region and Department	Road Accidents			Killed			Seriously Injured			Slightly Injured		
	2013	2014	%	2013	2014	%	2013	2014	%	2013	2014	%
Dytiki Ellas (West Greece)	26	31	19.2%	4	11	175.0%	4	6	50.0%	39	34	-12.8%
Aitolia, Akarnania	7	10	42.9%	1	3		2	2		13	11	
Achaia	10	11	10.0%	2	4		2	1		15	13	
lleia	9	10	11.1%	1	4		0	3		11	10	
Sterea Ellas	24	19	-20.8%	3	4	33.3%	4	4	0.0%	21	19	-9.5%
Voiotia	1	4	300.0%	0	1		0	2		1	3	
Evvoia	11	7	-36.4%	3	2		2	1		8	5	
Evrytania	0	1	-	0	0		0	0		0	3	
Fthiotida	9	5	-44.4%	0	0		2	1		9	4	
Fokida	3	2	-33.3%	0	1		0	0		3	4	
Attiki (Attica)	510	512	0.4%	22	19	-13.6%	30	13	-56.7%	556	593	6.7%
Peloponnisos (Peloponnese)	42	29	-31.0%	9	2	-77.8%	8	5	-37.5%	52	27	-48.1%
Argolida	11	6	-45.5%	3	1		1	0		9	6	
Arkadia	7	5	-28.6%	0	1		2	1		13	3	
Korinthia	14	11	-21.4%	3	0		2	2		20	11	
Lakonia	6	1	-83.3%	1	0		2	0		8	2	
Messinia	4	6	50.0%	2	0		1	2		2	5	
Voreio Aigaio (North Aegean)	3	4	33.3%	o	0	0.0%	1	2	100.0%	2	3	50.0%
Lesvos	1	4	300.0%	0	0		1	2		0	3	
Samos	0	0	0.0%	0	0		0	0		0	0	
Chios	2	0	-100.0%	0	0		0	0		2	0	
Notio Aigaio (South Aegean)	16	7	-56.3%	1	1	0.0%	6	4	-33.3%	12	3	-75.0%
Dodekanisos	11	3	-72.7%	1	0		4	3		7	1	
Kyklades	5	4	-20.0%	0	1		2	1		5	2	
Kriti (Crete)	17	5	-70.6%	5	0	-100.0%	10	2	-80.0%	7	3	-57.1%
Irakleio	8	0	-100.0%	1	0		8	0		2	0	
Lasithi	1	0	-100.0%	0	0		0	0		1	0	
Rethymni	3	1	-66.7%	2	0		1	0		2	1	
Chania	5	4	-20.0%	2	0		1	2		2	2	

Table 2. Road accidents and casualties, for January of the years 2012, 2013 and 2014

		January	Percentage Change				
Period:	2012	2013	2014	2013/2012	2014/2013		
Road accidents	867	857	853	-1.2	-0.5		
Killed	76	64	58	-15.8	-9.4		
Seriously injured	78	77	63	-1.3	-18.2		
Slightly injured	985	959	979	-2.6	2.1		
Casualties-Total	1,063	1,036	1,042	-2.5	0.6		

Diagram 1: Road accidents per 100,000 inhabitants

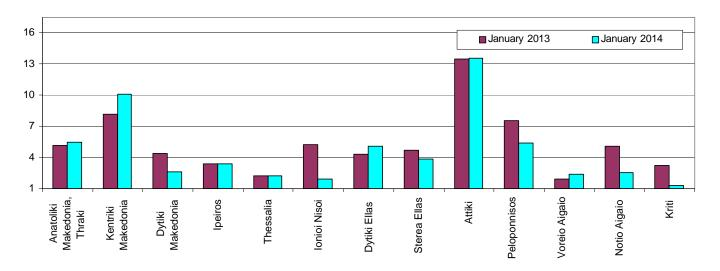


Diagram 2: Persons killed per 100,000 inhabitants

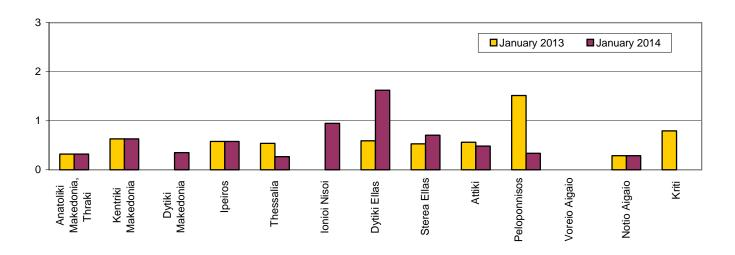


Diagram 3: Persons seriously injured per 100,000 inhabitants

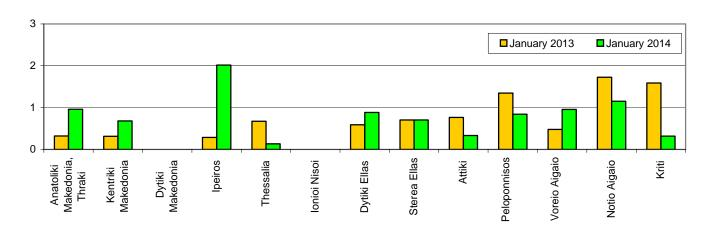
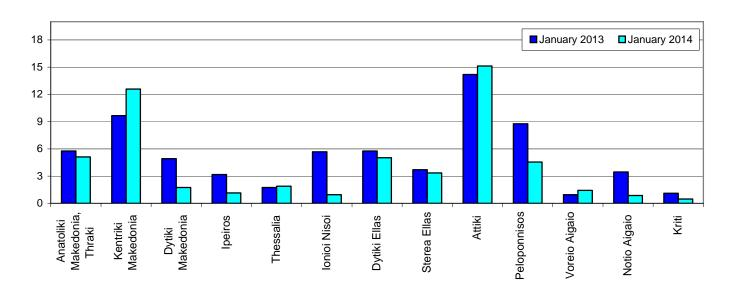


Diagram 4: Persons slightly injured per 100,000 inhabitants



EXPLANATORY NOTES

Survey on Road Accidents

The survey on road accidents is conducted on a monthly basis and it records, for each Department of Greece and for each month separately, the number of accidents by fatal and/or non-fatal accident, as well as the number of persons injured by categories (drivers, passengers, pedestrians). On a yearly basis, road accidents are further analyzed.

The competent agencies for filling in/collecting the questionnaires on road accidents are the local Police Authorities and the local Port Authorities of Greece.

The lower level of analysis for the place where an injury road accident occurred is the settlement (oikismos), which is described by a 8-digit geographic code. Data are collected on a monthly basis.

The main variables are the following: place of accident, kind of road, casualties, conditions of road surface and type of road.

Legal basis

The Survey on Road Traffic Accidents is governed by Council Decision 93/704/EC.

Reference Period

01.01.2014 to 31.01.2014

Availability of Results

Provisional data: 2 months after the accident Final data: 1 year after the reference year

National Definitions

Road accident (injury accident): Any accident involving at least one road motor vehicle in motion on a public road or square to which the public has access (excluding yards, industrial sites or vehicle depot of public transport enterprises), resulting in at least one injured or killed person. Accidents with only material damages are not included.

Person killed: Any person killed immediately or dying within 30 days as a result of an injury accident (This national definition applies since 01.01.1996)

Person injured: Any person who sustained an injury as result of an injury accident, and who normally needs medical treatment.

Seriously injured: Any person who sustained an injury as result of an injury accident, such as brain damages, mutilation, multiple injuries, which January result in lack of awareness or which are life-threatening.

Slightly injured: Any person injured who sustained minor and not life-threatening injuries.

Vehicle: For the purposes of road accidents statistics, vehicles include motor vehicles, trolleybuses, motorcycles, bicycles, motorbikes, agricultural and road making machines, animal and hand-drawn vehicles. Railway vehicles are excluded, unless the road accident involves one of the aforementioned types of vehicles and therefore, railway vehicles are considered vehicles.

Methodology

The questionnaires of the survey are filled in by the local Police Authorities and the local Port Authorities as well.

References

More information about road accidents is available on ELSTAT's website and more specifically at the link: $\frac{www.statistics.gr}{} > Statistical Themes > Health - Social protection > Accidents > Road Traffic Accidents.$

It should be noted that previous press releases and time series are available on ELSTAT's website: www.statistics.gr